

# DETECTING POTHHOLES USING CONVOLUTIONAL NEURAL NETWORK

DR.K.SIVARAMAN
Assistant professor
Dept. of computer science
and engineering.
Bharath institute of higher
education and research

GANTA DEEPAK
Dept. of computer science
and engineering.
Bharath institute of higher
education and research
Chennai,India
Chennai,India

MOHAMMAD SAMIUDDIN
Dept. of computer science
and engineering
Bharath institute of higher
education and research
Chennai,India

CHUKKA TILAKNAIDU PRAVEEN G

Dept. of computer science and engineering
BHARATH INSTITUTE OF HIGHER EDUCATION AND RESEARCH

#### **ABSTARCT:**

Roads are considered the main mode of delivery. But due to intensive street use and environmental elements, those roads need a protection schedule. Often this conservation isn't always achieved because of the impossibility of monitoring each vicinity or clearly due to ignorance. This ends in the formation of potholes, that's the reason of unwanted actions and most accidents. This article discusses pothole detection the usage of a digital camera installed on avenue lamps. Image processing techniques are used which tell the BMC officials in a timely way via digital method, consequently minimizing guide paintings. To complete the check, the proposed device changed into implemented within the Windows environment using the Open library CV. For powerful pothole detection, simple image processing strategies consisting of aspect detection and shape detection with Hough transforms are used.

#### **CHAPTER 1**

#### INTRODUCTION:

Potholes are bowl-formed holes in the street that may be up to 10 inches deep and are formed from avenue wear and weathering. They seem while the pinnacle layer of the road, bitumen, is worn away by means of truck visitors and exposes the concrete base. Once a pothole has fashioned, it is able to grow to numerous inches deep, and it hastens the rain method, making it one of the

principal reasons of automobile accidents. Potholes aren't best a main motive of vehicle injuries, but also can be fatal for bikes. Potholes on roads are especially risky for drivers when they power at excessive speeds. At pinnacle pace, the driver barely notices the bumps on the road floor. Also, if he drives thru potholes at high speed, the effect can reason the automobile's tires to burst. Although drivers can see a pothole earlier than they skip it, it is also too overdue for drivers to react to the pothole. A automobile may be suddenly braked or pulled rollover or

lower back. Based on the reasons, we decided to analyze the system of detecting potholes while using, and the proposed device will produce 3-D pothole information and tell the car driving force earlier of the gap from the pothole.

#### **CHAPTER 2**

#### LITERATURE SURVEY

## 1) Automatic pothole detection

Most of India's rural and suburban roads aren't perfect for using due to dark lanes, irregularly formed potholes, non-flag lighting and invisible traffic. This has resulted in many fatal injuries and severe damage to vehicles. Many strategies had been proposed within the beyond to discover those problems the use of image processing techniques. But work has been achieved appropriately to identify Indian roads with such troubles. Potholes can reason harm such as bent and broken photographs, bumps and harm to the underside of the car, automobile collisions and most important injuries. Therefore, the correct and speedy detection of potholes is one of the crucial roles for the right device in its (Intelligent Transportation System) provider system and street control system.

# 2) Open release and notification of street safety and bumps the use of IoT

One of the foremost issues in growing nations is street maintenance. Well-maintained roads make a fantastic contribution to a rustic's economy. Detecting road damages consisting of potholes and bumps no longer handiest enables drivers to keep away from injuries or automobile harm, but additionally enables the authorities to keep the roads. This article discusses the pothole detection techniques formerly defined and proposes a price-effective answer for detecting potholes and potholes on the road and for the driver's restoration in time to keep away from injuries or automobile damage. Ultrasonic sensors are used to hit upon bumps and bumps and

degree their intensity and height respectively. A proposed gadget to coordinate potholes and geographic irregularities using a GPS receiver Taehyung Kim and Seung-Ki [1] Ryu proposed a detection device that begins with noise elimination, followed by means of composition definition and a easy binarization method.

# 3) Intelligent detection of potholes and boundaries in car programs the usage of the Internet of Things.

Byeung-ho-Kang and Su-il-choi propose the idea of pothole detection using 2D lidar. This is a touchy method that uses pulses of mild to determine the surface of the earth. The essential disadvantage of this method is that it's miles very dependent on rain, fog, and many others. It additionally doesn't work well with massive ideas. The fee of get entry to is incredibly high. A 3d laser technique is proposed for detecting limitations and limitations. 3-D laser inspection is one of the most bendy and productive tendencies for correctly detecting huge 3D compositions of objects. This device makes use of laser pulses to detect an uneven area. This applies to 2d and 3d surfaces. The downside of the technique is that it requires publishprocessing to supply a useful output, i.E., the output have to be manipulated. And with the excellent gadget. Amila Akagić, Emir Buza and Samir Omanavich especially used the RGB rendering approach, a method that calls for more than one renderers who combine programming and rendering.

# 4) Detect and Notify Potholes and Bumps with the Android App

Vigneshwar et al. [1] done picture preprocessing primarily based at the difference among Gaussian filtering and clusterprimarily based photo segmentation strategies that were advanced to reap better effects. The important reason of this text turned into to discover a superior technique this is noticeably productive and correct compared to traditional techniques. Various pre-processing and photo segmentation methods for pothole identification the use of govt measures have to be considered. The observe of various image processing techniques for pothole popularity is finished via evaluating the overall performance scores for unique image segmentation photographs. To the detriment of this text, implementation of those image segmentation strategies using hybrid classifiers together with neural networks and despite the fact that rule-based, and the improvement of a separate product for pothole detection. I. Shiopu et al. [2] proposed a easy technique for figuring out and tracking objectives in movies with a digicam located inside a transferring car. The region from the pothole detection is selected as the place of the image wherein the road resolution is the most seen. The paper proposes an set of rules for pothole detection and tracking. Regions of interest (ROI) were decided on offline and candidate areas were generated using a thresholding algorithm. The high-quality elements of this card are its excessive accuracy and short lead times.

# 5) Prototype of vehicles potholes detection based blob detection method

Pothole detection methods which include; vibration-based totally strategies, reconstruction strategies, and imaginative prescient-based strategies and [5]. Varadharajadan et al [6] brought a pothole inspection device based totally imaginative and prescient. Pain pain from the returned of the smartphone takes pictures of the roads for remedy. The Superpixel SLIC variation algorithm is used to hit upon cracks or other avenue harm. Path losses are confirmed using a multi-pattern getting to know algorithm. From this it is clean that the device has the potential to apprehend the cracks of the direction and to hit upon cracks, patches, and so forth. Koch and John's [5] method in their faulty and non-faulty regions

to signify pothole detection. The algorithm includes three steps: photo segmentation, form extraction, texture extraction and assessment. Image segmentation is achieved the usage of a thresholding set of rules based on my parent. There are strategies for detecting the elliptic pothole primarily based at the detected shadows. The first is the morphological thinning impact of thinning pothole cracks. The 2nd is to proceed elliptically to match the ellipse. A faraway control robotic is used to accumulate records and simulate a excessive-pace automobile.

# 6) Real-time Road Deformation Detection Approach Using Image Processing

The studies for this undertaking specializes in the utility of photo processing for the purpose of differentiating street defects from the apparent street and different surrounding objects. As cited earlier than, the opposite processes use high-priced stereo cameras and laser weapons for 3D reconstruction, which can be computationally complicated and based totally on vibration, which has numerous dangers together with simplest cracks and potholes are recorded wherein the wheels transmit car deformations. Not passing between the wheels on both aspect. As described in the article by means of Emir Buza, who uses Otsu Thresholding, which segments pics to produce gray binary photos. Spectral clustering is then used to decide the shapes of irregularly shaped objects, consisting of direction deformations from decided on snap shots. However, the shadows of the surrounding objects and manhole covers also can be marked as blurry and do no longer carry out properly in low light conditions.

#### **CHAPTER 3**

#### SYSTEM DESIGN

#### PRESENTIAL SYSTEM:

- In the contemporary machine, detection begins with noise elimination, accompanied through brightness adjustment and simple viewing through binarization. Then noise removal is implemented to the binarized photo.
- After eliminating the noise, the process of extracting the contours of the divided objects is performed. The extraction of gadgets is followed via the choice and square zoning. By these kinds of methods the desired information approximately the pothole region is returned. And another pothole detection machine, that's divided into three subsystems. The first is a touchy subsystem that detects potholes by means of using an accelerometer or a digital camera that scans the road. Both are established within the car.
- Then the communique subsystem that arranges the facts between the WiFi get right of entry to and the cellular node. The get entry to factor publicizes facts about the stations in its place.
- In existing structures the pothole is detected the use of the accelerometer sensor on the telephone. This gadget is not automobile in nature. Complaints, in the event that they had been sent or stated to any public authority, can be made in this manner. This procedure can't be completely effective, as many human beings can't ignore the trouble. Even if human beings report a complaint with the Administrator, many pothole pictures may be repeated, that could cause a number of confusion. this In situation. if prioritization changed into finished, it'd be an optimized manner to accumulate regularly going on places that are laid low with potholes. Even if a pothole is found, there are many matters that cause disruptions in life, together with injuries that occur due to

trains. This can not be avoided in the current system.

## **Disadvantages**

- GSM generation is used, due to the delay inside the transmission of messages.
- . This is the amount the activity will pay
- . Severity is taken into consideration minor.
- It could be very pricey in nature and cannot be combined with the operating elegance motors.

#### **PROPOSED SYSTEM:**

This device uses the idea of IoT. The proposed gadget performs pothole detection and obstacle detection. When the auto is shifting on an choppy floor, accelerometer sensor fixed on it determines the attitude of inclination of the automobile. The second a pothole is detected, the digital camera may be turned on and a picture could be taken, the GPS region can be tracked to provide the longitude and latitude of the pothole. This information will initially be saved on the Raspberry Pi and sent to the server. A MySQL database is used to shop the best priority image with a region from the Raspberry Pi. The information is prioritized through the government in an effort to repair the failure that occurs at a specific place. At the identical time, the impediment is detected by way of an ultrasonic sensor, which notifies the motive force due to the detection of an obstacle both via a glowing LED or via a buzzer.

This ensures safety within the crowded arena.

Four.1. Advantages of the proposed machine

- An photograph is sent along with the vicinity for effective notification of severity.
- When Raspberry Pi is used, the value is low
- Energy intake is saved to a minimum.
- Efficient facts switch.

- Video taken with the digital camera module connected to the Raspberry Pi. Video frames are extracted and every frame is handled as an photo for further processing.
- The picture is first averaged, then with a Gaussian clear out, and in the end with a mean fade to eliminate undesirable photograph noise.
- In order to obtain a more accurate willpower of the boundaries of the intensity photograph, we changed the morphological system the usage of operations.
- These operations are generally carried out as non-linear operations that evaluate an array of images without changing the numerical values.
- The key operators of morphological operations are erosion and growth. We used the erosion after decay operations observed by way of two expansion iterations. Pothole detection makes use of an part detection method. The detection technique is a multilevel approach to detect a extensive variety of edges in pictures.

#### **FLOW CHART**



#### **REQUIREMENTS:**

System: windows 10, 64bit

Software tool: Anaconda Navigator, Spyder

Programming language: Python

#### **CHAPTER 4**

### **Image processing**

Images define the arena, every photograph has its very own story, it includes quite a few critical statistics that may be beneficial in lots of methods. This data can be received the usage of a method referred to as photograph processing.

It is a center factor of computer vision that plays a critical position in many actual-world examples, along with robotics, self-using cars, and object detection. Image processing allows us to simultaneously system and remodel thousands of photos and extract useful statistics from them. It has huge packages in almost all international locations.

Python is one of the programming languages used for this reason. Its remarkable libraries and tools assist to remedy the challenge of photograph processing very efficiently.

In this newsletter you will study conventional algorithms, strategies and tools for image processing and obtaining the desired end result.

Let's cross into it!

What is photograph processing?

As the name sounds, photograph processing method picture processing, and this may encompass numerous methods till we reach the aim.

The very last end result can be both within the form of an photo, or inside the form of a proper operation of this image. This may be used for in addition analysis and choice making.

But what's an photograph?

The image may be represented as a double function F(x, y), wherein x and y are nearby coordinates. The magnitude of F at a sure price of x, y is referred to as the intensity of the photograph at that factor. If the x, y &

importance price is finite, we call it a virtual picture. An order is an arrangement of factors organized in columns and rows. Image factors are elements that incorporate depth and coloration records. The photograph can also be rendered in 3-D, wherein the x,y,z coordinates come to be nearby. The factors are arranged inside the womb. This photograph is known as RGB.

#### Source

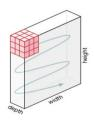
There are one-of-a-kind kinds of pictures:

- RGB Image: Contains 3 layers of a 2D photo, these layers are pink, inexperienced and blue channels.
- Grayscale picture: These pictures incorporate sun shades of white and black and incorporate best one channel.

Convolutional Neural Network
In summary, ConvNets Convolutional Neural

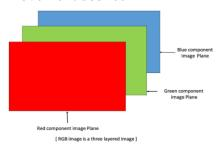
Network has three layers:

• Layer of Convolution (CONV): they're the primary blocks of CNN, the operation of convolution is to be done. The detail concerned inside the convolution operation at this level is referred to as the center/clear out (matrix). The kernel plays horizontal and vertical shifts depending on the step rate till the entire image is traversed.

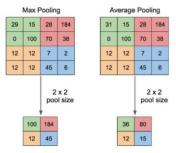


Movement of the kernel | Source

#### Core movement source

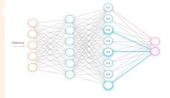


Pool stage (POOL): This level is responsible for dimensionality discount. This allows reduce the processing energy required for the MGE. Two sorts of contribution: most contribution and medium contribution. Max the middle vicinity included inside the picture. The union average of all of the average values is again in the part of the photograph protected by means of the middle.



Pooling operation | Source

• Fully related layer (FC): Fully related layer (FC) works with left inputs, wherein each enter is hooked up to all neurons. If present, FC layers are normally observed on the cease of the range architecture.



Fully linked layers supply

Rhoncus specially used to extract features from an image using its layers. CNNs are extensively used in image classification where every enter photograph is passed through a sequence of layers to achieve a chance price between 0 and 1.

Image processing tools

### 1. OpenCV

It stands for Open Source Computer Vision Library. This library consists of over 2000 optimized algorithms beneficial for computer vision and system mastering. There are numerous ways to use opency in picture processing, a number of them are listed under:

- Convert pictures from one shade to any other, including among BGR and HSV, BGR and gray, etc.
- Make image threshold as easy threshold, adaptive threshold, etc.
- Image smoothing, such as custom photo filtering for drawing snap shots and drawing pics.
- Performing morphological operations on pyramid pix.Building a photograph. Foreground form extraction from images using the GrabCut algorithm. Image remedy set of rules the usage of water 2. Scikit-image It is an open supply library used for image pre-processing. Machine gaining knowledge of uses integrated functions and may perform complex picture operations with some functions. Numpy arrays and libraries are quite easy even for those who are new to Python. Some of the operations that can be performed with a scikit photograph; To put in force the threshold operation, use the try\_all\_threshold() technique at the photo. It will use seven algorithms on the global threshold. There is a parameter within the filter out.
- To sharpen the detection, use the sobel method within the filter module. This method calls for a 2D grayscale picture as enter, so the photograph wishes to be converted to grayscale.



- To carry out Gaussian smoothing, use the Gaussian approach in the filter module.
- To observe histogram equalization, use the exposure module, practice regular histogram equalization to the authentic photo, use the equalize equalization method, practice adaptive equalization, use the equalize equalize() method.
- To rotate the photograph, use the rework feature inside the module.
- To rescale an picture, use the rescale() characteristic from the rework module.
- To practice morphological operations, use the binary\_erosion() and binary\_dilation() features inside the morphology module.

case you discover some thing with one hundred fifty, then update it with 255, otherwise zero.

• You also can show RGB channels one after the other. It can be carried out with this code snippet:

To make the purple channel test\_img[:,:,0], make the inexperienced channel test\_img[:,:,1] and feature the blue channel test\_img[:,:,2].

#### **Python:**

#### PYTHON.

Python is a excessive-degree programming language broadly used for popular cause programming via Guido van Rossum and became first launched in 1991. Python, an interpreted language, has a design philosophy that emphasizes code clarity (specially using whitespace indented for character blocks instead of curly braces or key phrases) and a syntax that allows programmers to express ideas in fewer methods. Lines of code as possible. In languages like C++ or Java. The language gives a framework for writing

programs both small and large. Python has a dynamic kind and memory control system, numerous supports programming paradigms, item-orientated including programming, vital programming, functional programming, and procedural styles. It has a large and full-size library. Python interpreters are available for many operating systems, permitting you to run Python code on a selection of structures. CPython, regarding the implementation of Python, is an open source program and has a network improvement model, as do nearly all of its implementations. CPython is operated by means of the non-income corporation Python Software Foundation.

#### **OPENCV\***

OpenCV (Open Source Computer Vision) is a functional programming library designed specially for real-time pc imaginative and prescient. It turned into first evolved with the aid of Intel, then by way of Willow Garage and then by using Itseez (which turned into later received through Intel). The library is pass-platform and unfastened to apply underneath the BSD open supply license.

OpenCV helps TensorFlow, Torch/PyTorch and Caffe deep learning frameworks.

#### **APPLICATIONS:**

OpenCV's application areas include:

- Toolboxes for 2D and 3-d functions
- Evaluating the emotions of the ego
- Face popularity gadget
- Gesture reputation
- Human Interaction (HCI)
- Mobile robotics
- emotional intelligence

- The object is the same
- Segmentation and popularity
- Stereo imaginative and prescient stereopsis: depth perception from 2 cameras
- Structural Motion (SFM)
- Motion monitoring
- Augmented fact

To help a number of the above areas, OpenCV includes a statistical device mastering library containing:

- Increase
- Decision Tree Training
- Gradient Boosting Trees
- Expectation Maximization Algorithm
- okay-next algorithm
- Naive Bayes classifier
- Artificial neural networks
- Random Forest
- Support Vector Machine (SVM)
- Time neural networks
  (DNN)

# PROGRAMMING LANGUAGE

OpenCV is written in C++ and its foremost interface is in C++, however it nonetheless keeps a less complete, albeit significant, old C interface, bindings in Python, Java and MATLAB/OCTAVE. The APIs of those gear may be found within the internet documentation. Shells in other languages along with C#, Perl, Ch, Haskell and Ruby had been advanced to inspire adoption by a much wider audience.

Since version 3.4, OpenCV.Js is a JavaScript binding for a pick subset of OpenCV capabilities for the net platform.

All new applications and algorithms in OpenCV are actually developed in C++ interface.

#### HARDWARE ACCELERATION

If the library detects Intel primitives integrated into the gadget, it'll use these proprietary optimized routines for proper acceleration.

CUDA-primarily based GPU interface has been beneath improvement seeing that September 2010.

An OpenCL-primarily based GPU interface has been under development because October 2012, document version 2.Four.Thirteen.3 can be observed at docs.Opency.Org.

#### OS SUPPORT

OpenCV runs on the following desktop running systems: Windows, Linux, macOS, FreeBSD, NetBSD, OpenBSD. OpenCV runs on the subsequent mobile working structures: Android, iOS, Maemo, BlackBerry 10. The user can get the professional releases from SourceForge or take hold of the latest sources from GitHub. OpenCV uses CMake.

#### **Conclusion:**

We have demonstrated and tested the pothole and non-pothole detection using various deep learning classifier algorithms. The performance of these models are measured and compared using various parameters like accuracy, precision, and recall. We achieved an accuracy of 89.66% by Pothole and non-pothole detection using numerous deep gaining knowledge of classifier algorithms has been confirmed and tested. The performance of these fashions is measured and in comparison the use of various parameters such as accuracy, reproducibility

and keep in mind. We carried out 89.Sixty six% accuracy with InseptionResNetV2 and DenseNet201, which is better than other fashions.

In this gadget, we explored some preferred troubles that affect the generality of any model for computerized pavement assessment. Image version is defined in terms of photograph length, distance to the pothole from the camera attitude, and lighting fixtures consequences. We trained an occasion detection model on the Kaggle pothole dataset. We used a faster RNN with Inception V2 because the base version for item detection. To test the generality of the version, we used a ramification of conditions. together with small photograph sizes, extraordinary photo sorts, and lighting fixtures effects. We have attempted to identify factors that affect the sample of publicity to generative potholes. These consist of photo size, digital camera supply, mild ranges, and digicam disturbances. To check out these factors, we carried out 4 experiments. In each experiment we examine one circumstance.

#### **References:**

- 1. Workshop on Mobile Computing System and Applications, 2021
- 2. R Gass, J Scott, C Diot, "Measurements of In-Motion 802.11 Networking", IEEE
- 3. X Zhang, JK Kurose, BN Levine, D Towsley, H Zhang, "Study of a busbased disruption-tolerant network: mobility modeling and impact on routing", 13th annual ACM international conference, 2021
- 4. "http://dev.emcelettronica.com/datasheet /st/LIS3L06AL", Datasheet of ST LIS3L06AL accelerometer, JAN 2021
- 5. "http://www.its.dot.gov/vii", RITA | ITS | Vehicle Infrastructure Integration, JAN 2021
- 6. "http://www.gps.gov/", Global Positioning System, JAN 2022

- 7. JW Byers, M Lubyt, M Mitzenmachert, "A Digital Fountain Approach to Reliable Distribution of Bulk Data", SIGCOMM, 2022
- 8. M Mitzenmacher, "Digital fountains: a survey and look forward", Information Theory Workshop, 2021. IEEE, 2021
- "Pothole detection System using WiFi", Mtech project Report submitted by Shonil Vijay, JUL 2021
- 10. "FireBird Reference manual", Embedded and real Time Systems Lab, Computer science and Engineering Department, IITB 2021

